

#### **NW Mineral Province Discovery Program**

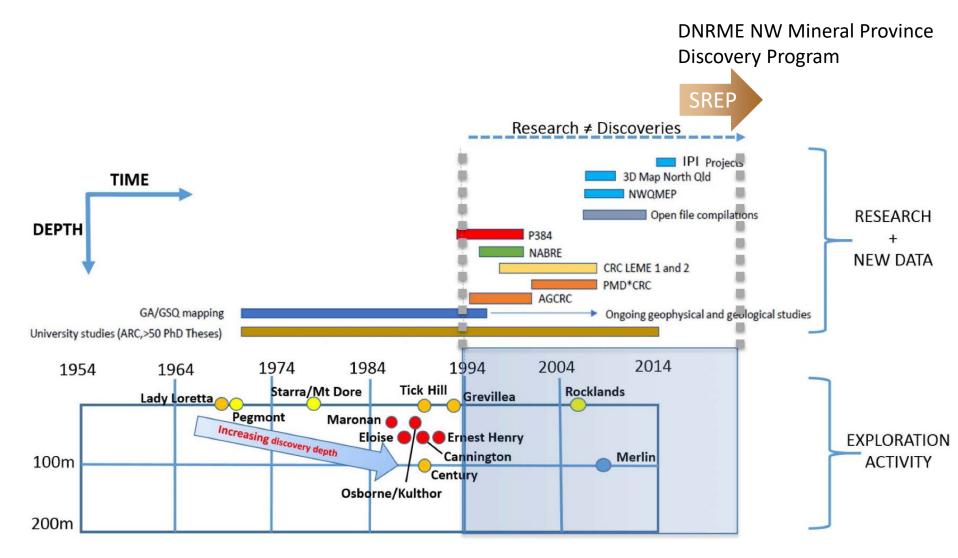


# **Compilation Update**

R Valenta – February 2018



### Recent history – discoveries and studies







#### Current state

#### NWMP mines are maturing

- Short time frame to closures
- Declining economics of remaining

# Lack of exploration success – need for a "step change"

- Multiple research projects and compilations over decades
- Strong base of data and knowledge
- Potential to improve industry focus of precompetitive products
- Untried approaches required

# Decline in technical resources for exploration companies

- Declining exploration expenditure
- Decreasing resources for technical support

#### Increased role of junior companies

- Shorter time frames
- Need to reach drill stage quickly
- Need to maintain investor interest

#### New discoveries will not be easy

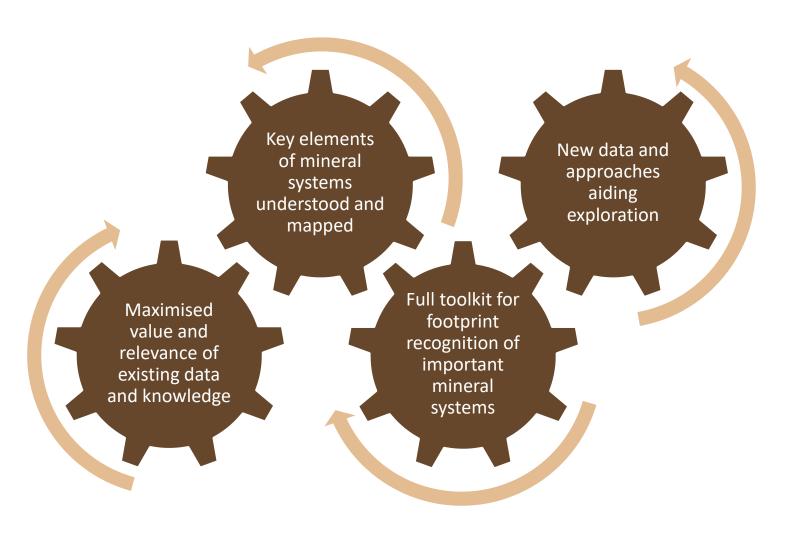
- Subtle
- Blind
- Buried under younger cover







#### Future state







### NWMP Discovery Program Components




#### Comprehensive compilation

- updating the existing open file data compilations (to extent possible)
- distilling the results of geoscientific studies
- ensuring that this information is comprehensive, spatially consistent, wellexplained
- delivered in a form which can be easily used by explorers and other projects




#### Mineral systems insight

- Regional structural/stratigraphic targeting frameworks
- Mineral systems and footprints
- Studies of Igneous fertility
- New insights from data analytics



#### **Exploration toolkits**

- Atlas of Northwest Mineral Province mineral deposits
- Geochemistry over post-mineralisation cover sequences
- Halo models for recognition of blind or covered systems



#### Transformative new data and interpretations

- New regional airborne gravity gradiometry
- Cover geochemical surveys
- Targeted drilling
- New interpretations of existing precompetitive datasets

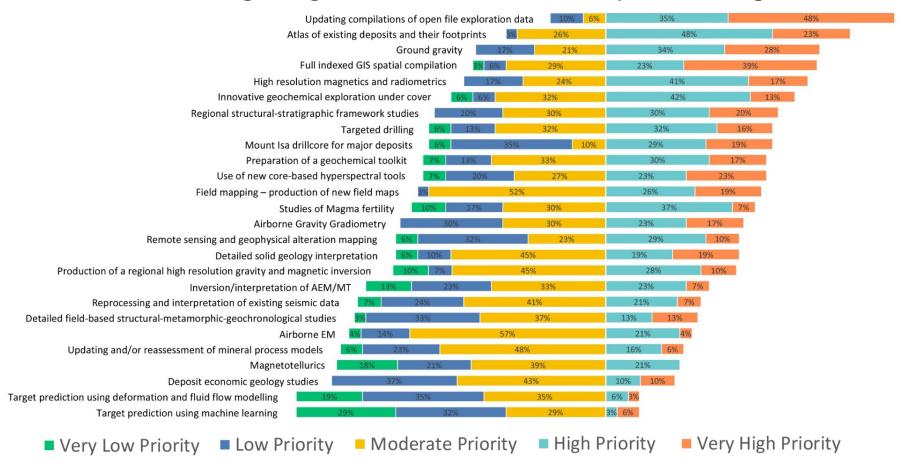






## Survey of Industry - results

- Responses from a range of major and junior companies
- Roles covering range from MD/CEO to Project Geologist

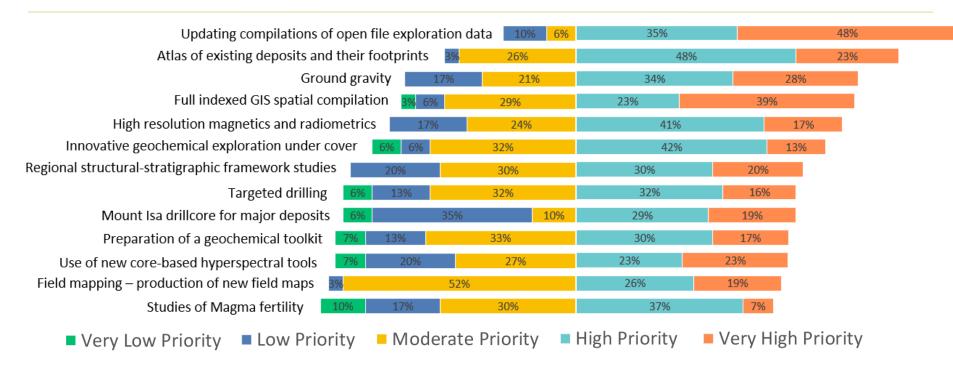








## Survey of Industry – top half priorities

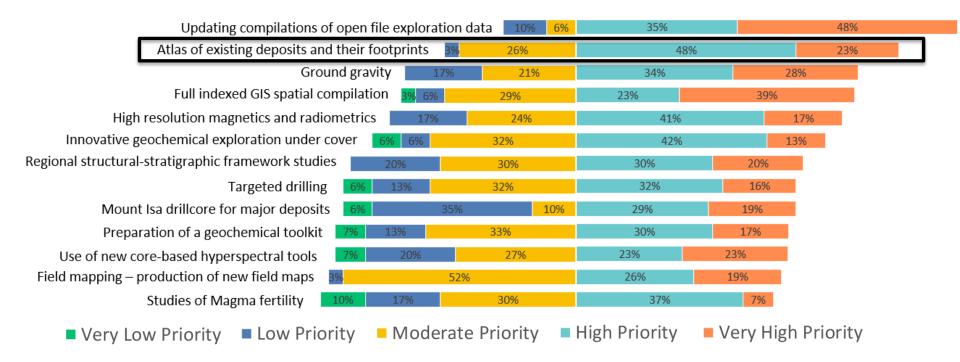


- Open file exploration data (1/26)
- Atlas of existing deposits and footprints (2/26)
- Full indexed GIS spatial compilation (4/26)
- Mount Isa drillcore repository (9/26)


















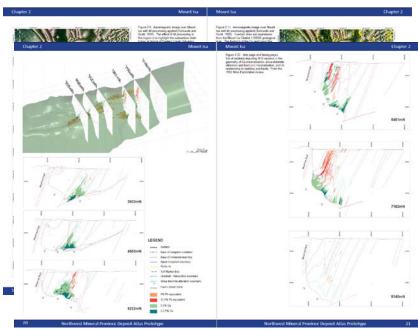


Basic geology and geophysics








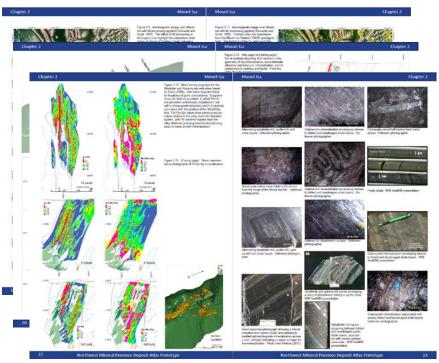


Basic orebody geometry











Metal zoning and ore examples











Halo mineral zoning











Updated solid geology







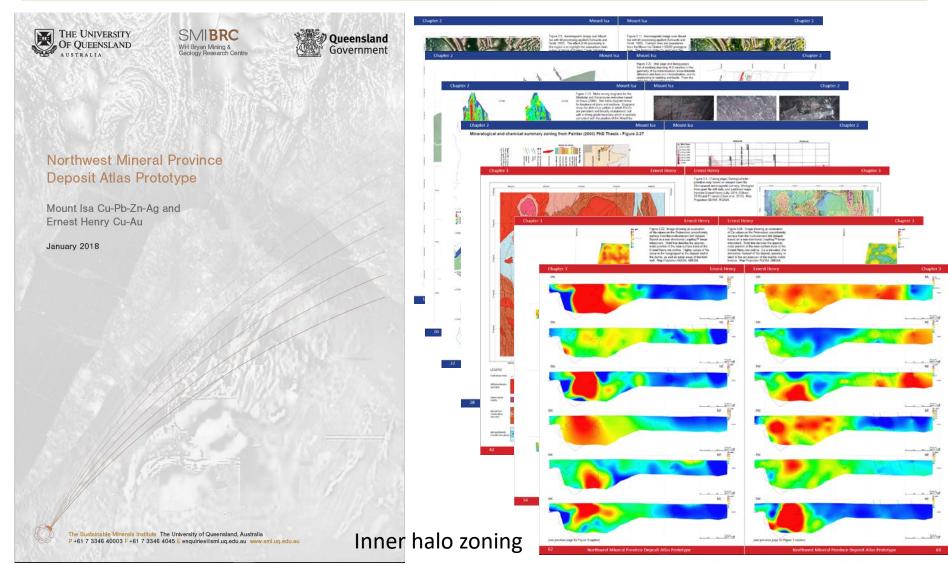


Trace element zoning - plan





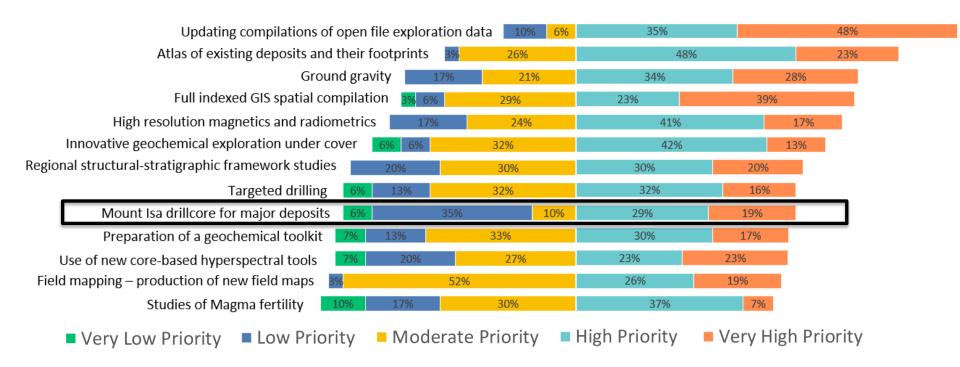








# Mount Isa Region Drillcore Collection









### Mount Isa drillcore repository

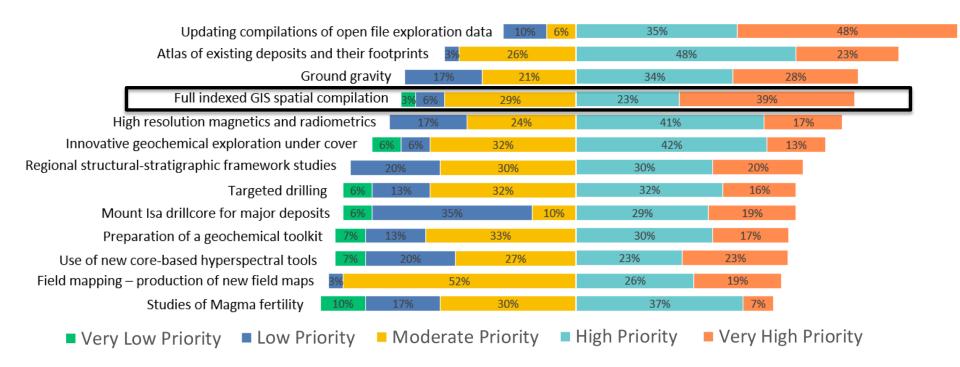
- Key resource for explorers in the region
- Representative core and accompanying information all major deposits
- Collection under way







### Full indexed spatial data compilation









### Full indexed GIS spatial compilation

- Faceted spatial data index
- Updated time-space chart
- GIS time-sliced stratigraphy, structure, igneous events
- 2D isopachs/depths from existing 3D models
- Exploration target compilation
- Compilation of miscellaneous legacy datasets
  - Metamorphic map
  - NABRE sections
  - CRC LEME regolith maps
  - Others as available
- Update of solid geology interpretation where justified

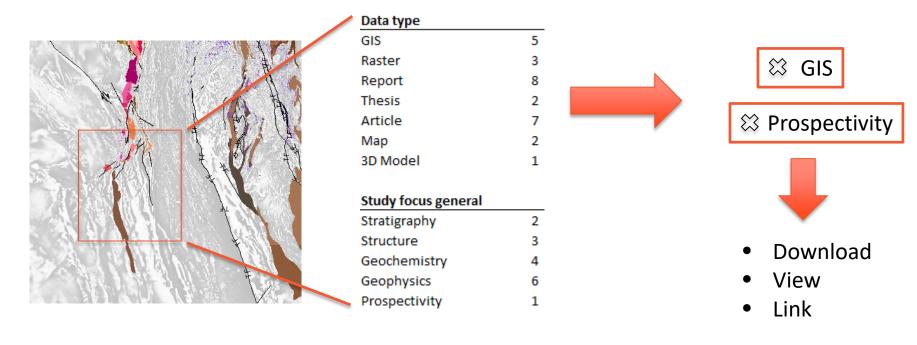






## Faceted spatial data index

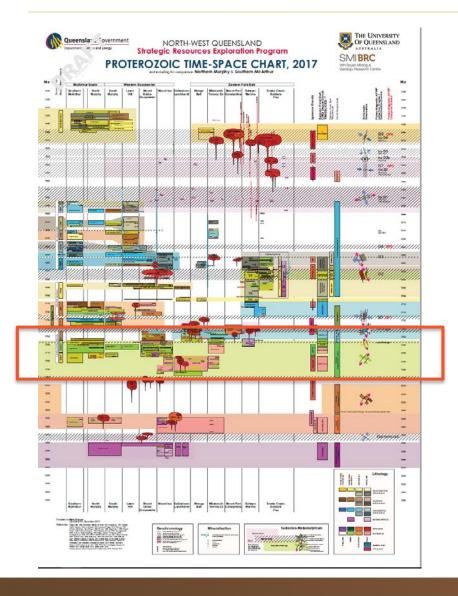
- Full compilation of reports, theses, publications, etc.
- Categorised by study focus, data type, mineralisation style,...
- Spatially indexed
- Faceted search by theme







# Updated time-space chart



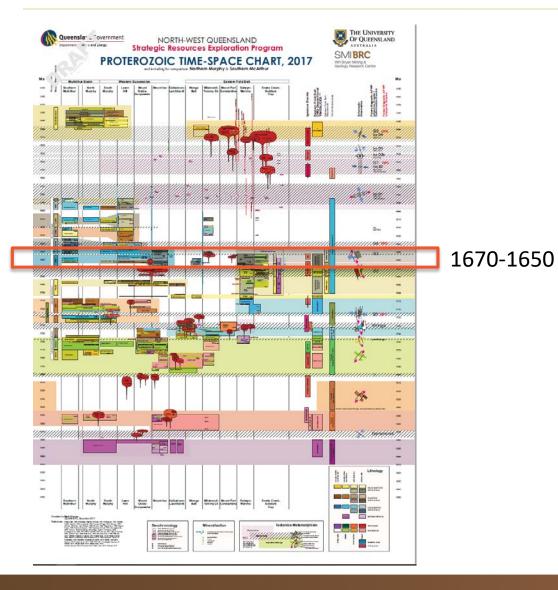
1740-1800








# Updated time-space chart

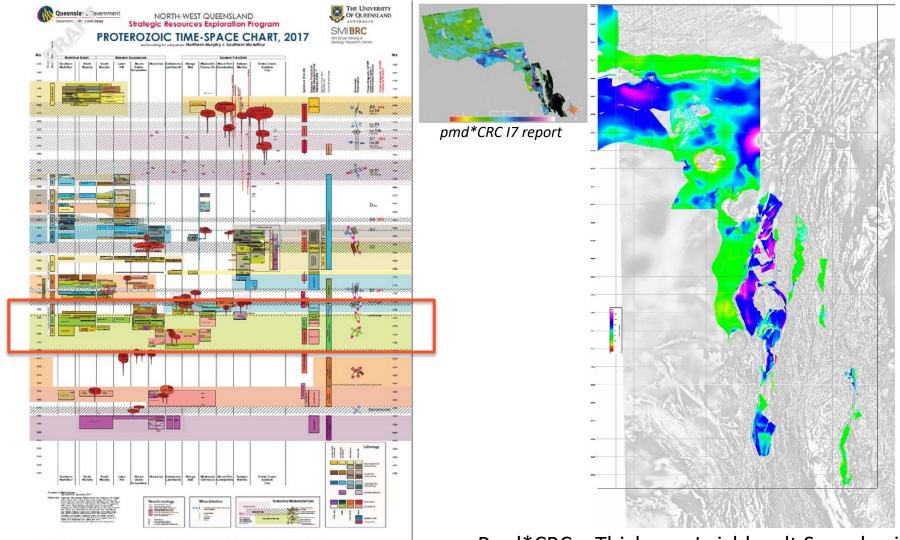








# 2D isopachs/depths from existing 3D models

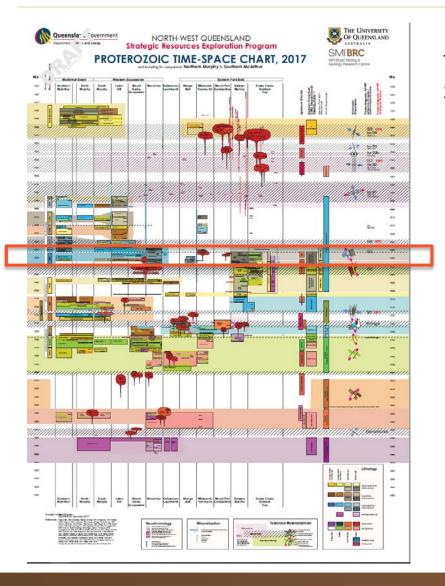


Pmd\*CRC – Thickness Leichhardt Superbasin



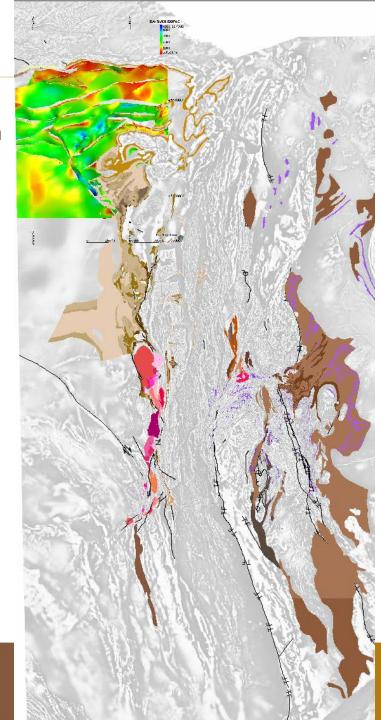


# Isopachs from 3D models



Pmd\*CRC – Thickness Isa Superbasin

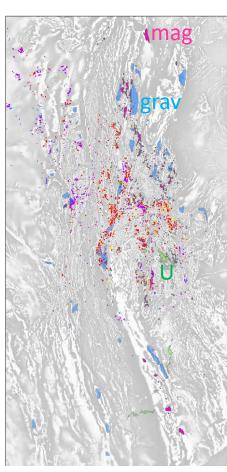
1670-1650










# Exploration target compilation



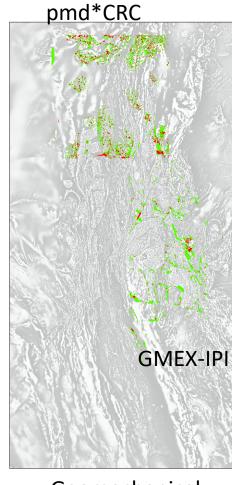




Conceptual



Prospectivity



Geomechanical







### **Current Status and Next Steps**

#### Current Status

- Time-space compilation complete
- Atlas Prototype complete
- Target compilation complete
- Spatial data index well progressed
- Core collection under way
- Legacy datasets near completion
- Solid geology updates under way

#### Next Steps

- Expand Atlas Prototype (Mt Isa/EH) to full atlas of all deposits
- Full core collection
- Additional studies based on gap analysis







#### **Success Scenarios**

1. In exposed and data-rich areas of the Mount Isa region: Value-added interpretation of geoscientific datasets, combined with state-of-the-art data analytics, uncovers a previously unrecognised or underappreciated target which turns into a major discovery

2. In areas under relatively thin cover: New insights into key controlling features and halos related to known deposits, combined with new geophysical and deeplooking geochemical data, result in a new major discovery

3. In deeply covered areas:
New interpretations and 4D models allow mapping of high priority target regions, and a new major discovery is made with the aid of these interpretations and new datasets



